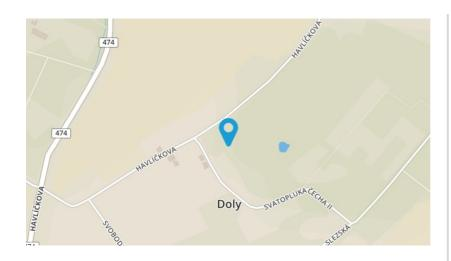
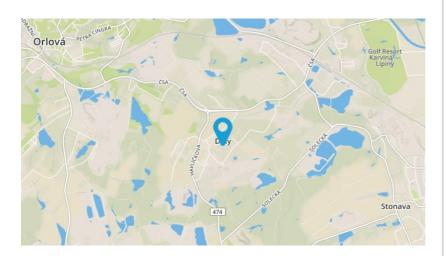
Smart Park Karviná (PZ nad Barborou)







locality information

TYPE

Available sites

PLACE

Karviná

AREA AVAILABLE

900 000 m²

TECHNICAL INFRASTRUCTURE

Project planning underway to install technical infrastructure and transport access for adequate capacity (water main, storm and sanitary sewers, electricity supply, light-current systems, gas main, heat supply, site roadways).

1ST CLASS ROAD OR MOTORWAY WITHIN 10 KM

Yes

RAILWAYS WITHIN 10 KM


Yes

AIRPORT WITHIN 50 KM

Yes

TYPE OF USE

Site for light industrial manufacturing services, business activities, production and services subject to precisely determined conditions





Brief description

A strategic development zone; the creation of the zone was approved by the Czech government in 2013. Asental Land and the Moravian-Silesian Region are collaborating on preparations for future use. The site is adjacent to roads (I/59 and II/474). The site is zoned for manufacturing industry.

